

ITEM 6b - PLAN/2017/1307

Part Of 5 Acres And Land To South Of Brookwood Lye Road, Woking.

Demolition of an existing one-storey dwelling and ancillary structures associated with the existing caravan park (SG) which provides 13 permanent and 2 temporary pitches at Five Acres, to construct a replacement two-storey dwelling and a replacement caravan park comprised of 19 permanent pitches with hard and soft landscaping and relocated access (Amended/additional information/plans received 20 January 2021)









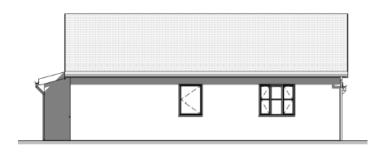
Site Location Plan – PLAN/2017/1307



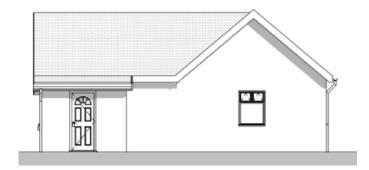
Existing Dwelling – PLAN/2017/1307



Elevation - North



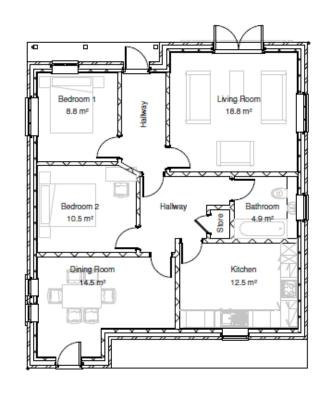
Elevation - East



Elevation - South



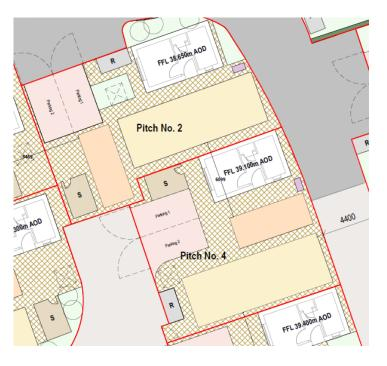
Elevation - West



Proposed Site Plan – PLAN/2017/1307

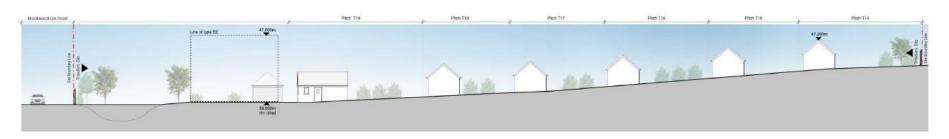


Extract Showing pitches 2 and 4

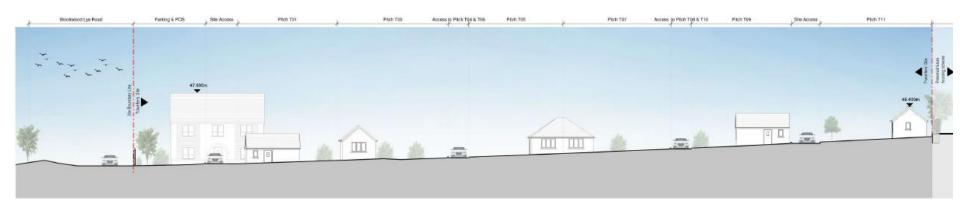


Cross Sections – PLAN/2017/1307

Section facing East – Dwelling outlined and Pitches 19-14

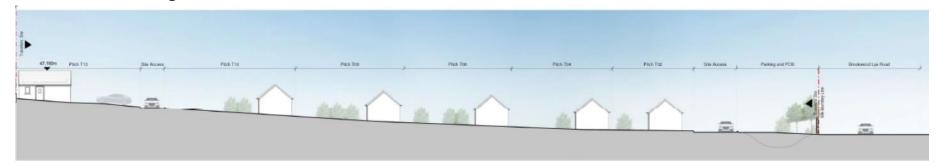


Section facing East – Dwelling and Pitches 1-11




Cross Sections - PLAN/2017/1307

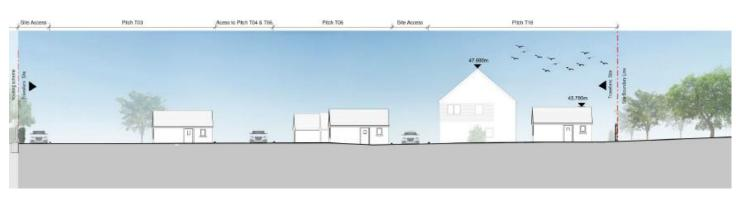
Section facing West from internal access road



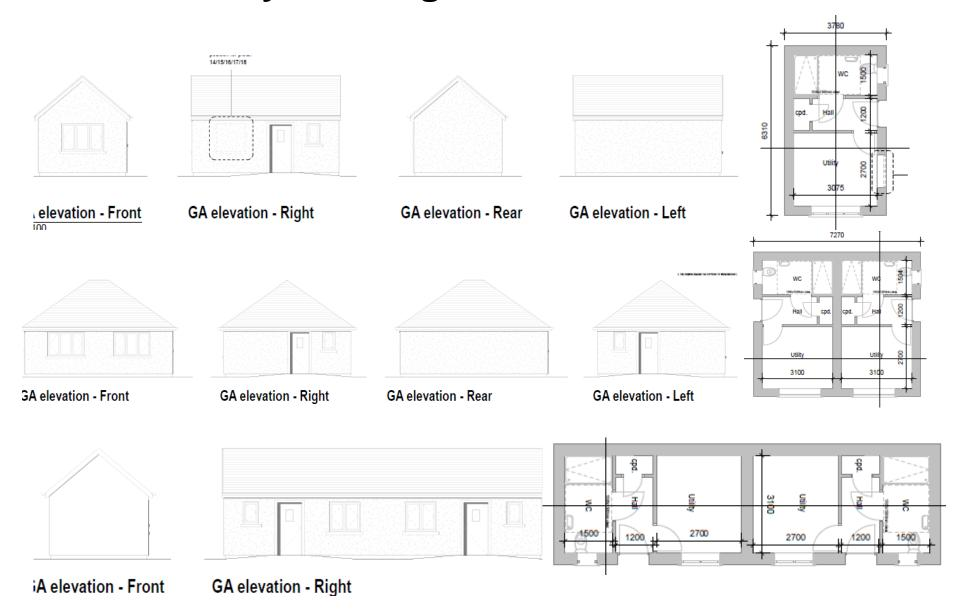
Section along Southern boundary of site facing North



Section facing North (through centre of site)



Utility Buildings – PLAN/2017/1307



Proposed Dwelling Elevations – PLAN/2017/1307



Proposed Dwelling Floor Plans – PLAN/2017/1307

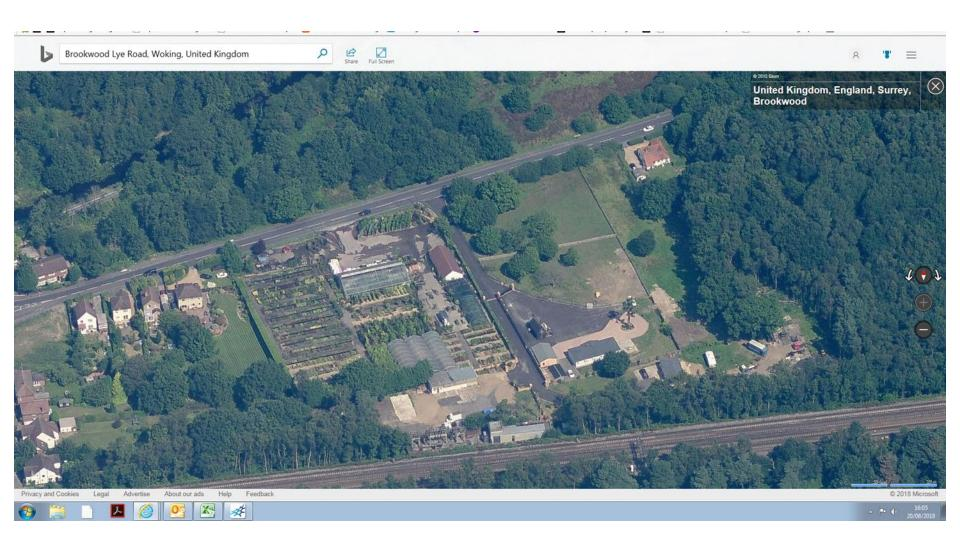


Ground floor

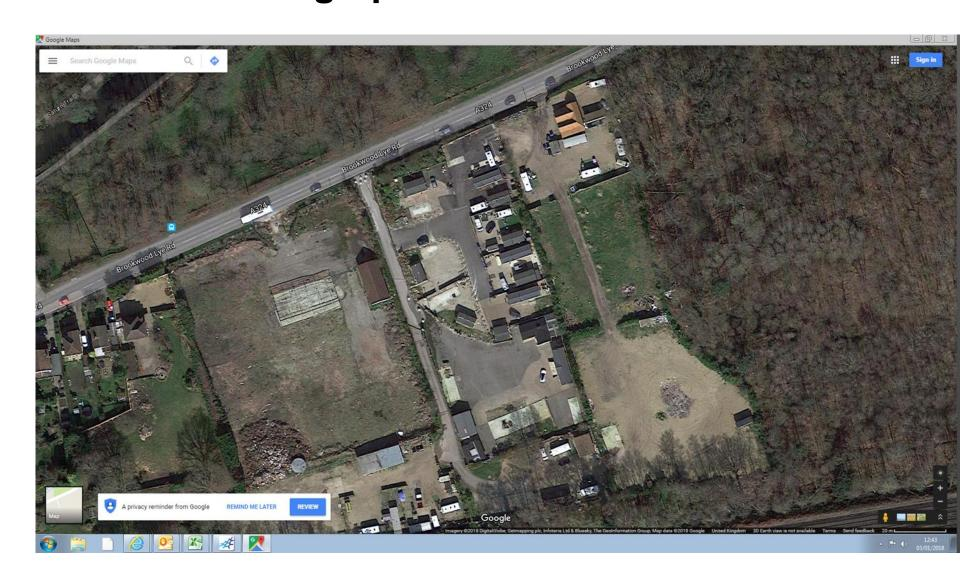


First floor


Aerial Photograph of site – PLAN/2017/1307



Aerial Photograph of site – PLAN/2017/1307



Aerial Photograph of site – PLAN/2017/1307



Street View of site – PLAN/2017/1307

